
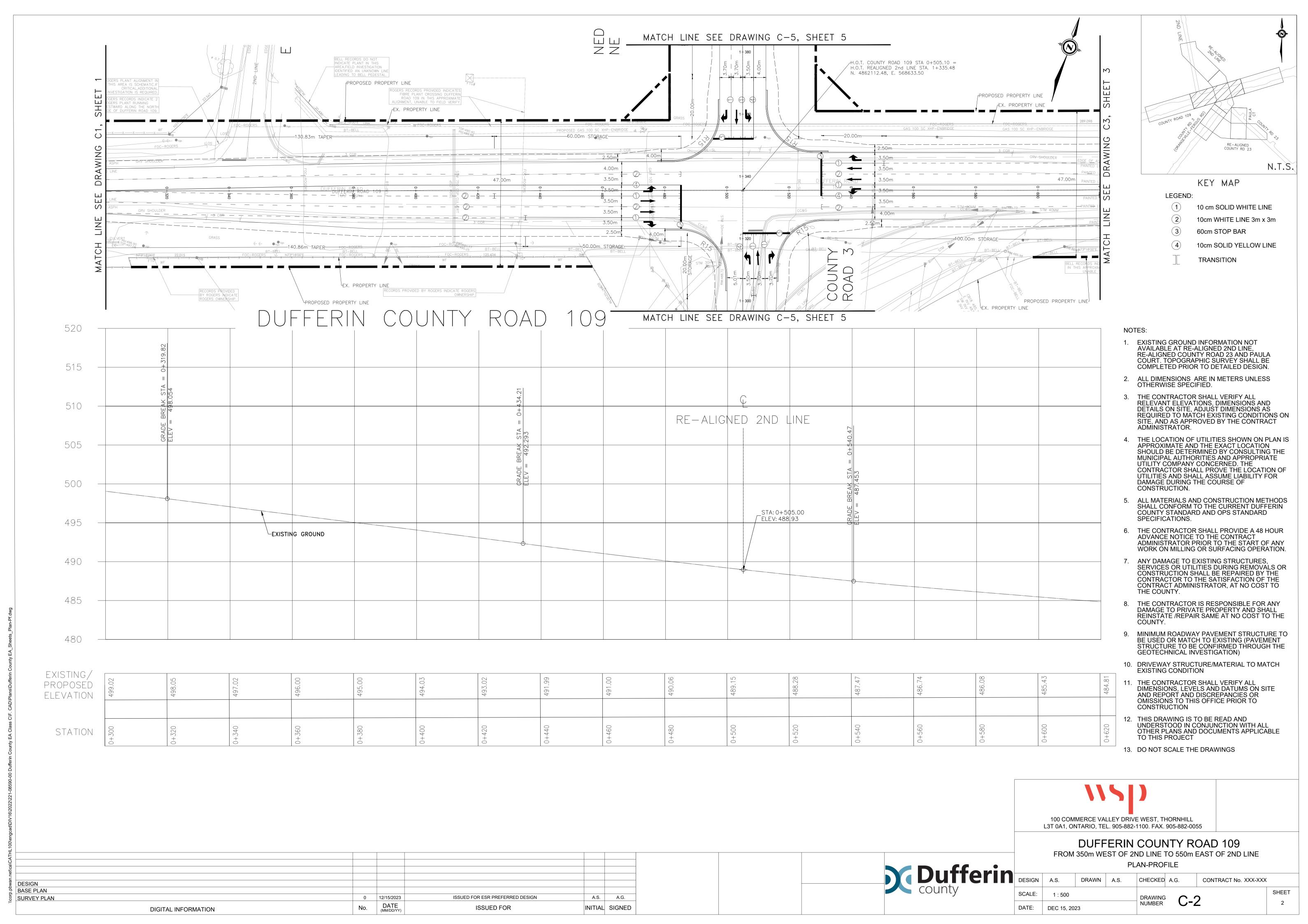

March, 2024 221-08590-00


APPENDIX N

Preliminary Design Plan









ISSUED FOR ESR PREFERRED DESIGN

ISSUED FOR

A.S. A.G.

INITIAL SIGNED

0 12/15/2023

DATE (MM/DD/YY)

DESIGN BASE PLAN

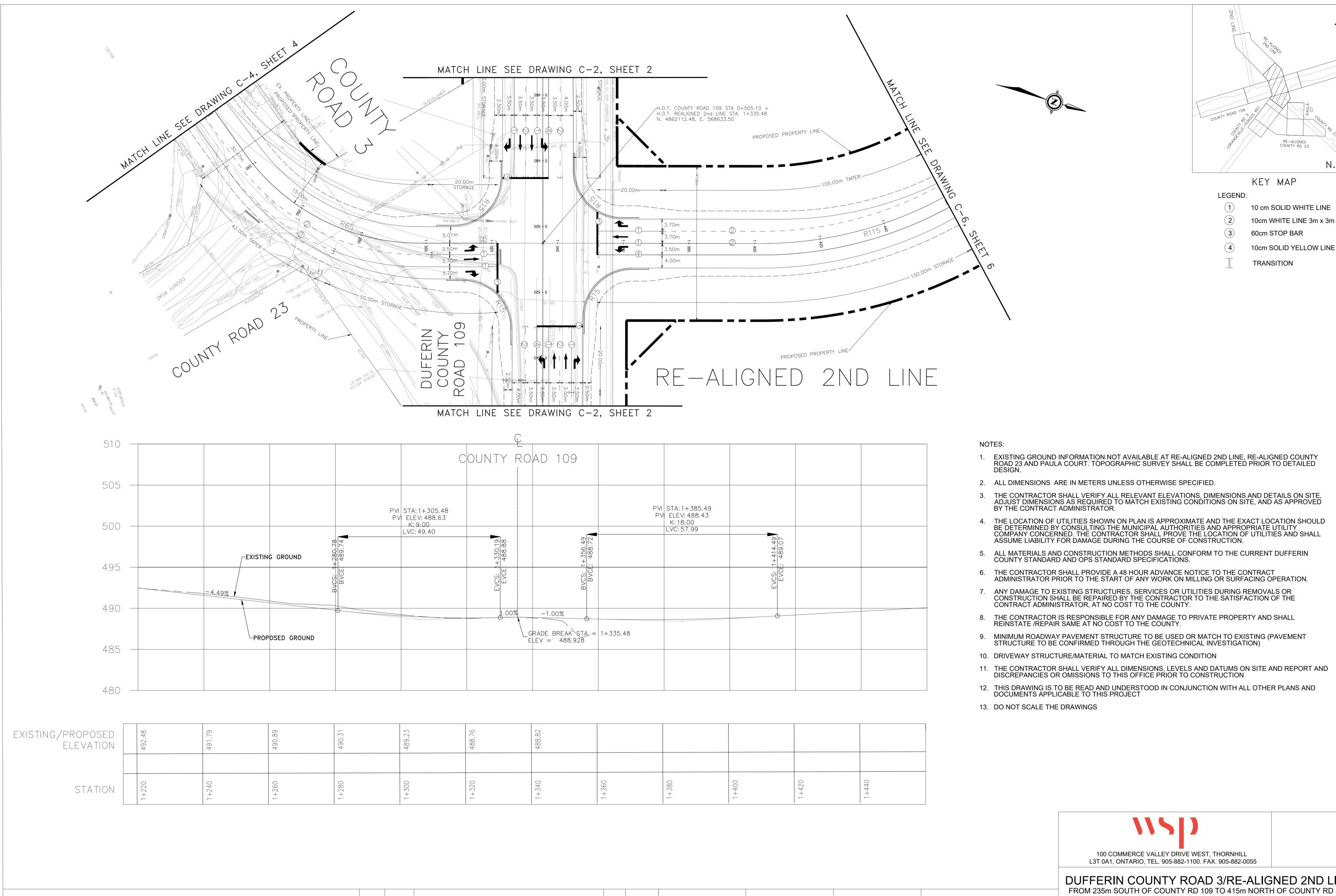
SURVEY PLAN

DIGITAL INFORMATION

DUFFERIN COUNTY ROAD 3

FROM 235m SOUTH OF COUNTY RD 109 TO 415m NORTH OF COUNTY RD 109 PLAN-PROFILE

CONTRACT No. XXX-XXX DRAWN A.S. CHECKED A.G. SHEET SCALE: 1:500 DRAWING C-4 NUMBER DATE: DEC 15, 2023



A.S. A.G.

INITIAL SIGNED

0 12/15/2023

No.

DATE (MM/DD/YY

ISSUED FOR ESR PREFERRED DESIGN

ISSUED FOR

DESIGN BASE PLAN

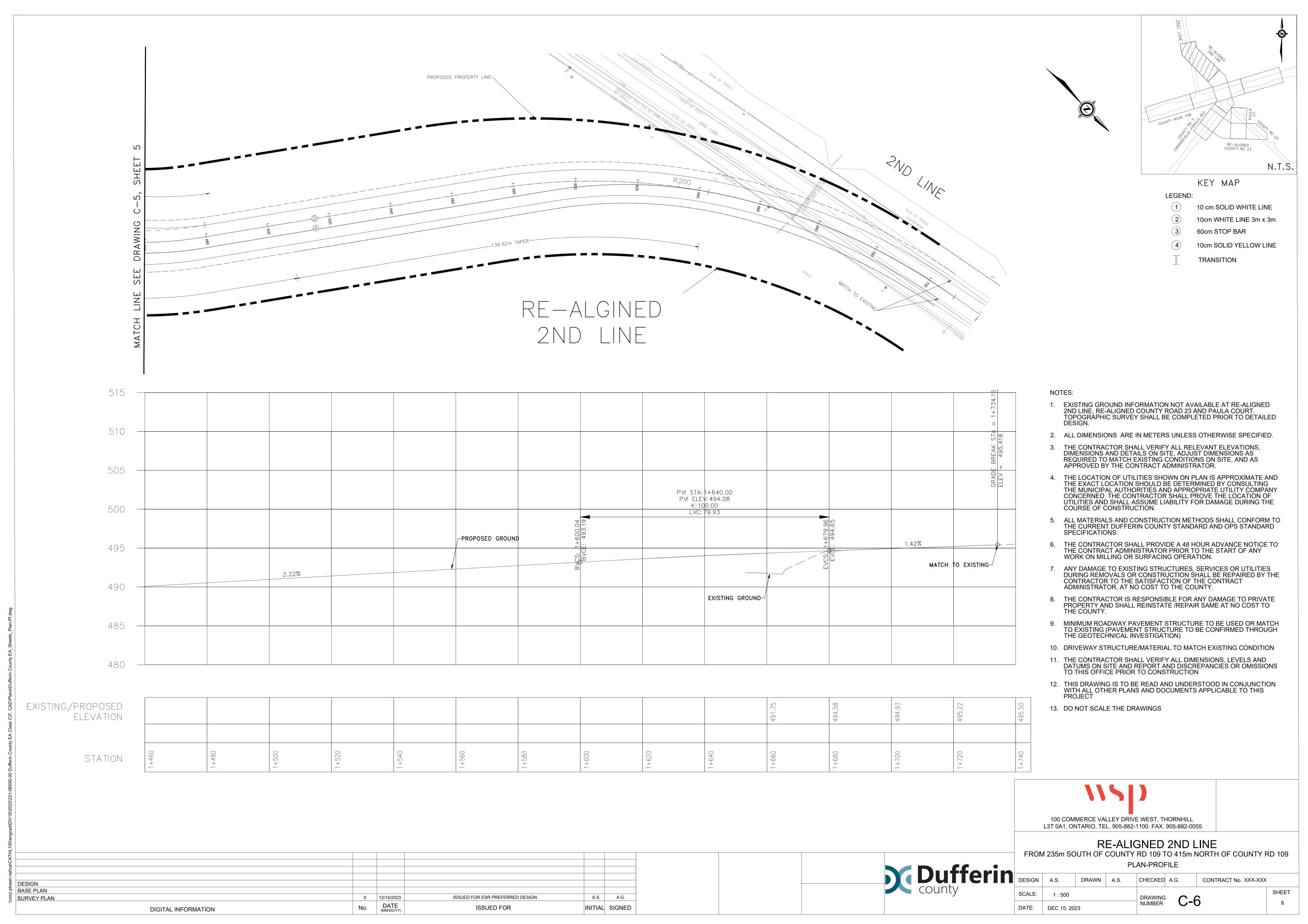
SURVEY PLAN

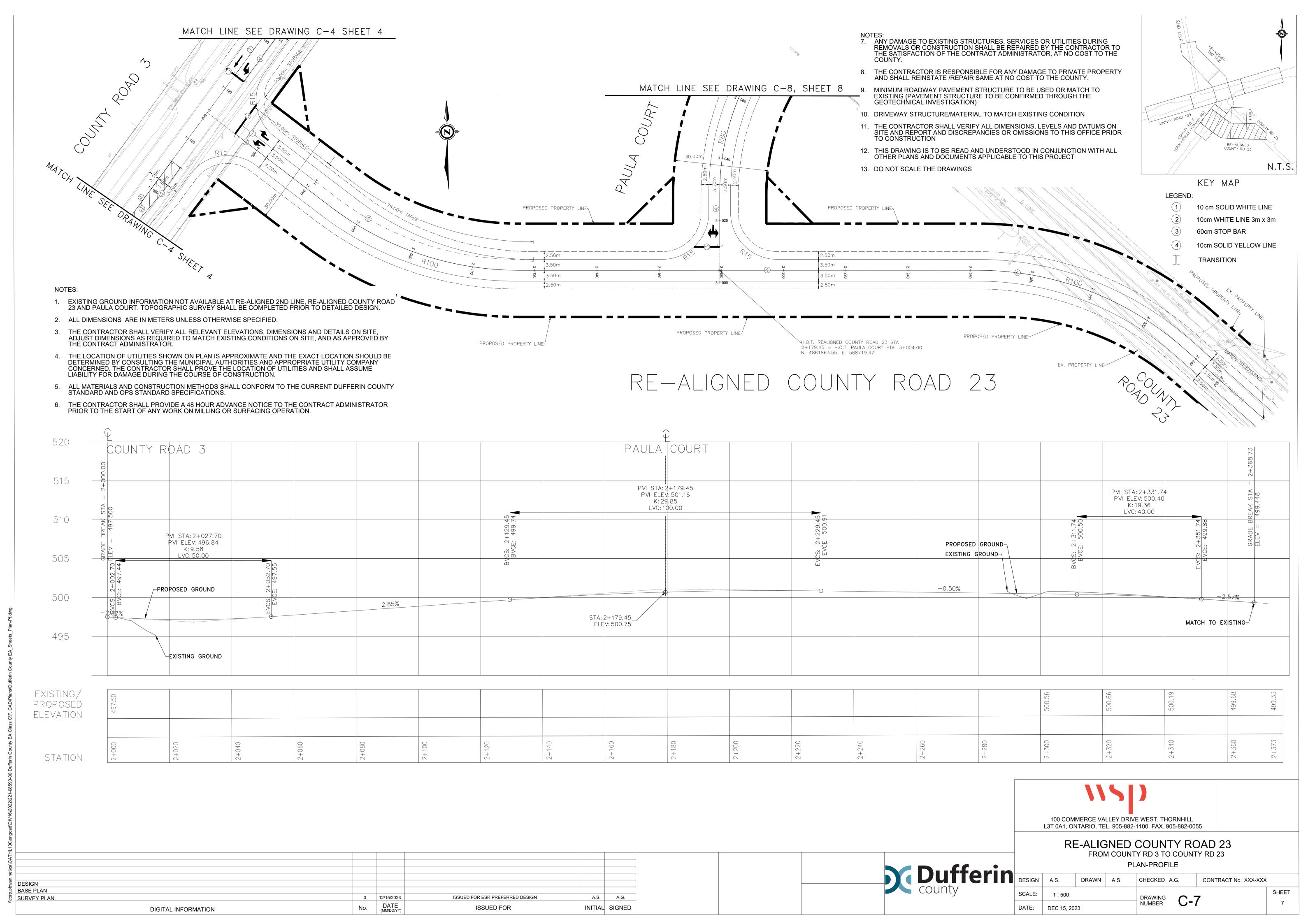
DIGITAL INFORMATION

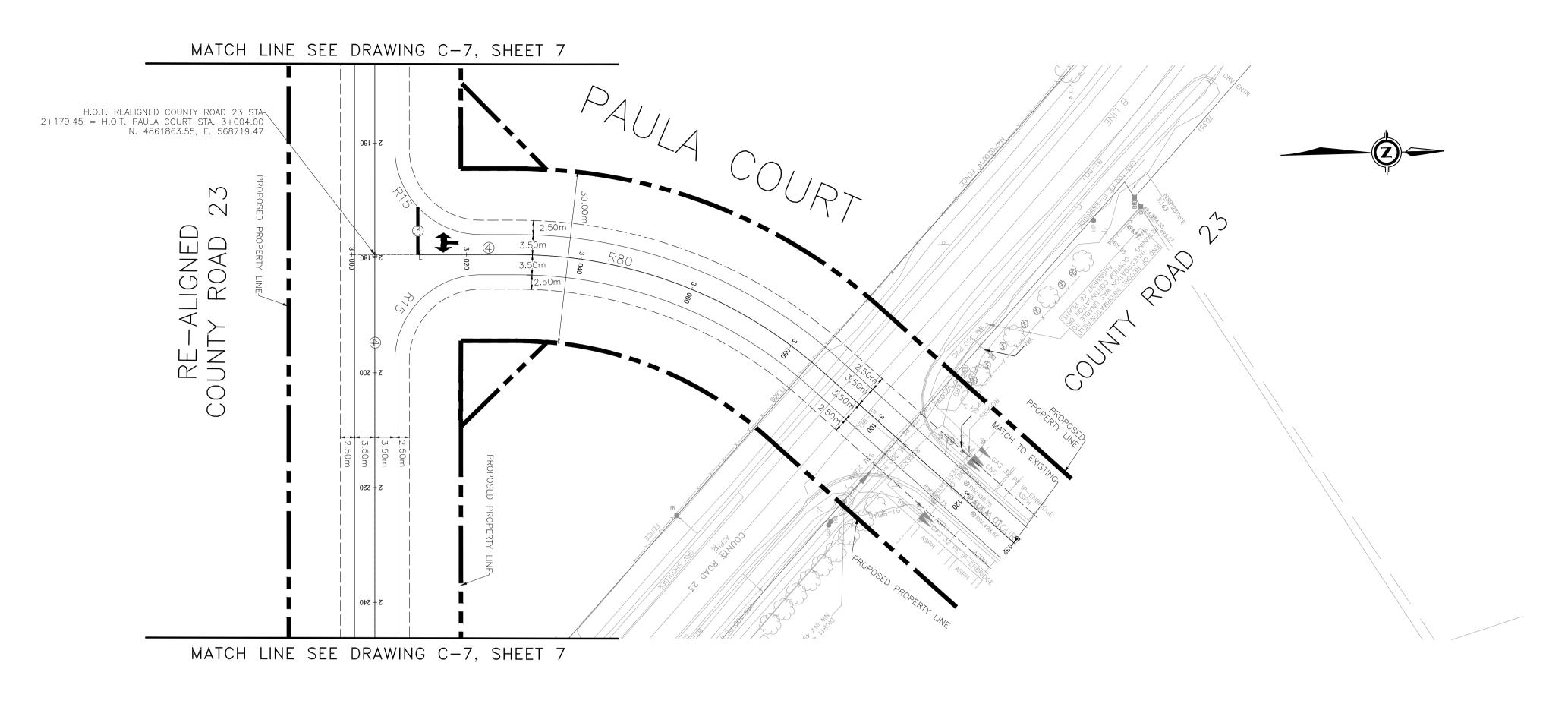
DUFFERIN COUNTY ROAD 3/RE-ALIGNED 2ND LINE FROM 235m SOUTH OF COUNTY RD 109 TO 415m NORTH OF COUNTY RD 109 PLAN-PROFILE

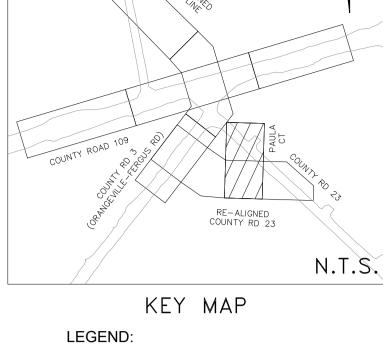
N.T.S.

DRAWN A.S. CHECKED A.G. CONTRACT No. XXX-XXX SHEET SCALE: 1:500 DRAWING C-5 NUMBER DATE: DEC 15, 2023

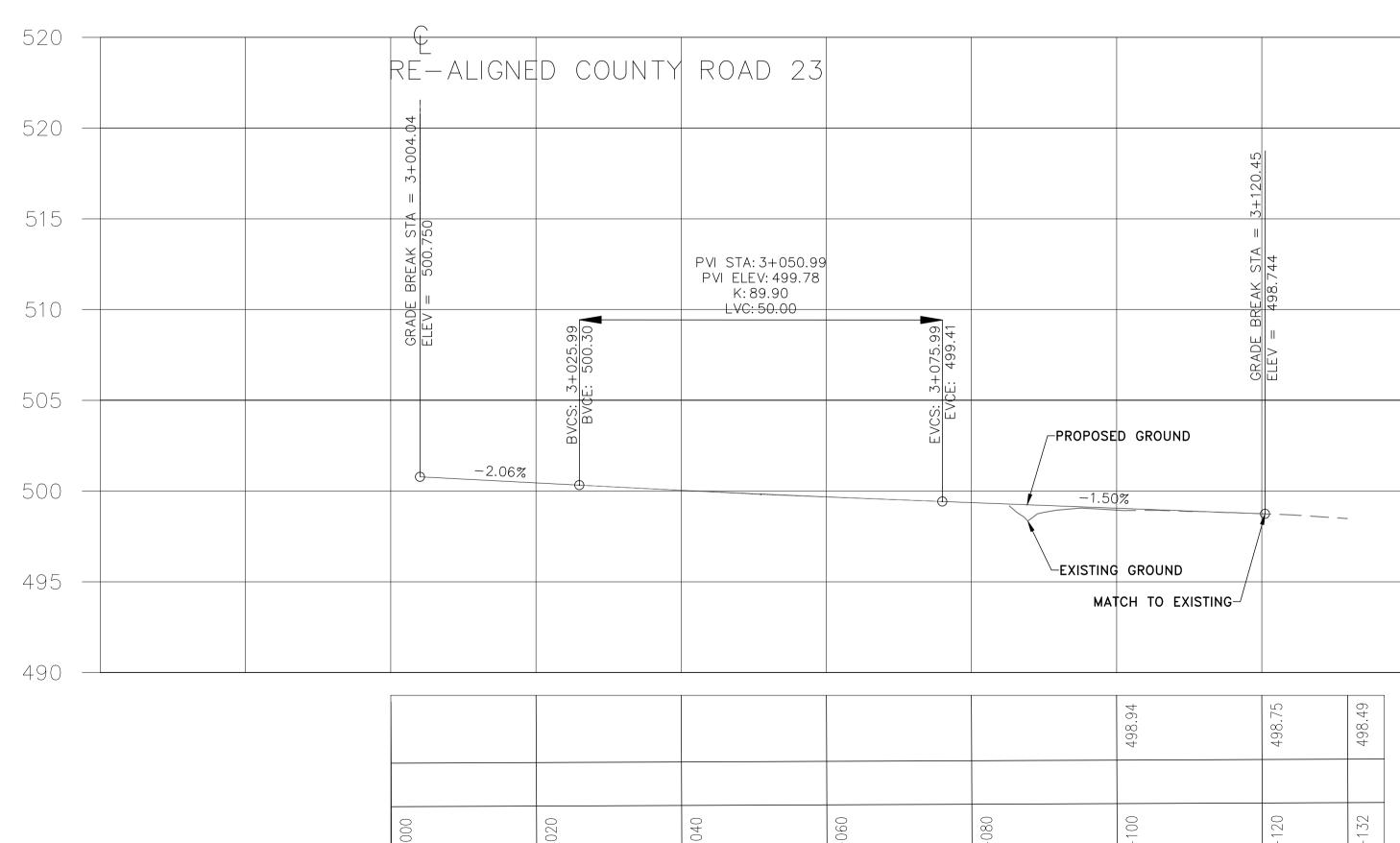








- 10 cm SOLID WHITE LINE
- 10cm WHITE LINE 3m x 3m
- 60cm STOP BAR
- 10cm SOLID YELLOW LINE
- TRANSITION



- EXISTING GROUND INFORMATION NOT AVAILABLE AT RE-ALIGNED 2ND LINE, RE-ALIGNED COUNTY ROAD 23 AND PAULA COURT. TOPOGRAPHIC SURVEY SHALL BE COMPLETED PRIOR TO DETAILED DESIGN.
- 2. ALL DIMENSIONS ARE IN METERS UNLESS OTHERWISE SPECIFIED.
- THE CONTRACTOR SHALL VERIFY ALL RELEVANT ELEVATIONS, DIMENSIONS AND DETAILS ON SITE, ADJUST DIMENSIONS AS REQUIRED TO MATCH EXISTING CONDITIONS ON SITE, AND AS APPROVED BY THE CONTRACT ADMINISTRATOR.
- 4. THE LOCATION OF UTILITIES SHOWN ON PLAN IS APPROXIMATE AND THE EXACT LOCATION SHOULD BE DETERMINED BY CONSULTING THE MUNICIPAL AUTHORITIES AND APPROPRIATE UTILITY COMPANY CONCERNED. THE CONTRACTOR SHALL PROVE THE LOCATION OF UTILITIES AND SHALL ASSUME LIABILITY FOR DAMAGE DURING THE COURSE OF CONSTRUCTION.
- ALL MATERIALS AND CONSTRUCTION METHODS SHALL CONFORM TO THE CURRENT DUFFERIN COUNTY STANDARD AND OPS STANDARD SPECIFICATIONS.
- THE CONTRACTOR SHALL PROVIDE A 48 HOUR ADVANCE NOTICE TO THE CONTRACT ADMINISTRATOR PRIOR TO THE START OF ANY WORK ON MILLING OR SURFACING OPERATION.
- 7. ANY DAMAGE TO EXISTING STRUCTURES, SERVICES OR UTILITIES DURING REMOVALS OR CONSTRUCTION SHALL BE REPAIRED BY THE CONTRACTOR TO THE SATISFACTION OF THE CONTRACT ADMINISTRATOR, AT NO COST TO THE COUNTY.
- THE CONTRACTOR IS RESPONSIBLE FOR ANY DAMAGE TO PRIVATE PROPERTY AND SHALL REINSTATE /REPAIR SAME AT NO COST TO THE COUNTY.
- MINIMUM ROADWAY PAVEMENT STRUCTURE TO BE USED OR MATCH TO EXISTING (PAVEMENT STRUCTURE TO BE CONFIRMED THROUGH THE GEOTECHNICAL INVESTIGATION)
- 10. DRIVEWAY STRUCTURE/MATERIAL TO MATCH EXISTING CONDITION
- 11. THE CONTRACTOR SHALL VERIFY ALL DIMENSIONS, LEVELS AND DATUMS ON SITE AND REPORT AND DISCREPANCIES OR OMISSIONS TO THIS OFFICE PRIOR TO CONSTRUCTION
- 12. THIS DRAWING IS TO BE READ AND UNDERSTOOD IN CONJUNCTION WITH ALL OTHER PLANS AND DOCUMENTS APPLICABLE TO THIS PROJECT
- 13. DO NOT SCALE THE DRAWINGS



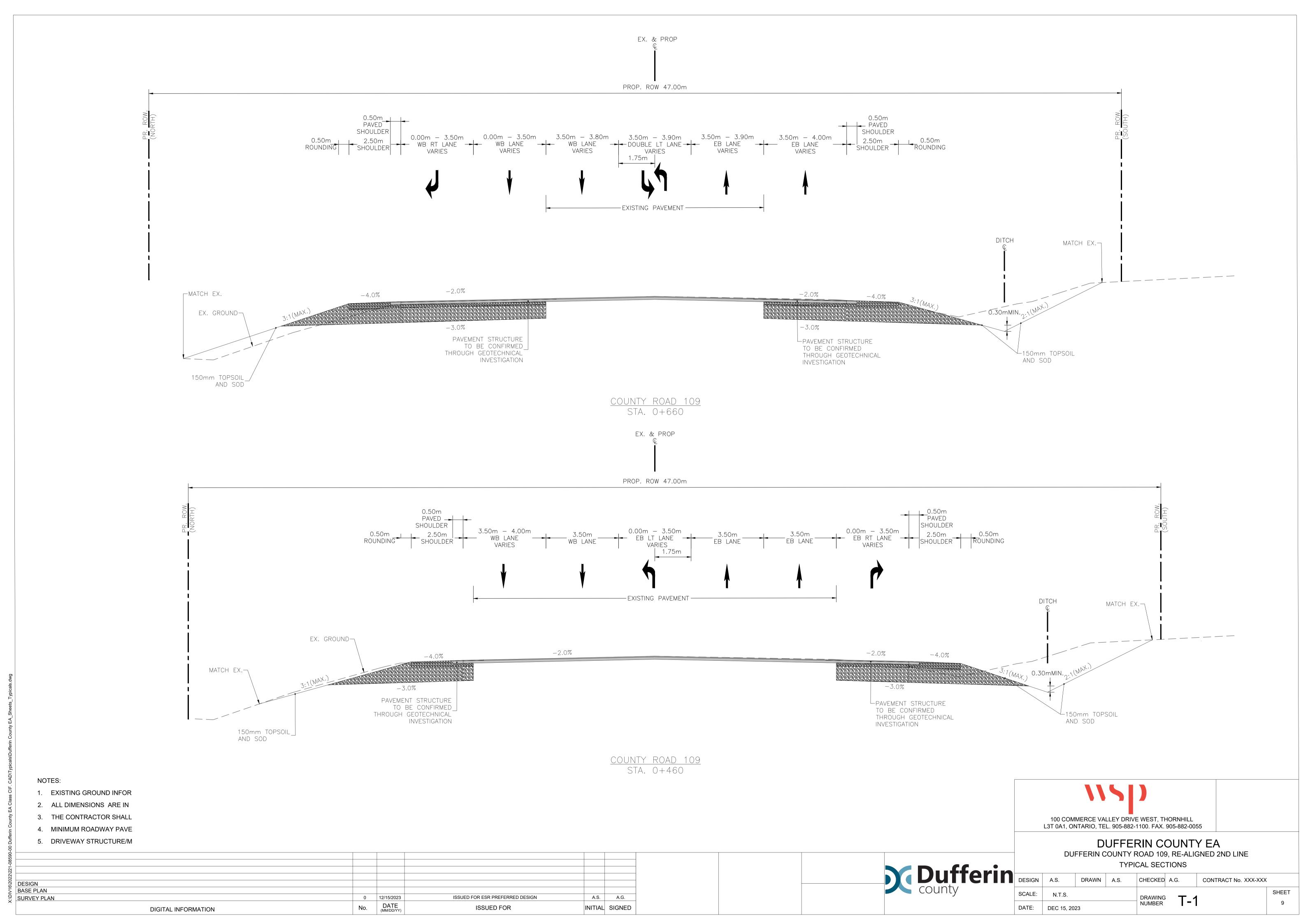
100 COMMERCE VALLEY DRIVE WEST, THORNHILL L3T 0A1, ONTARIO, TEL. 905-882-1100. FAX. 905-882-0055

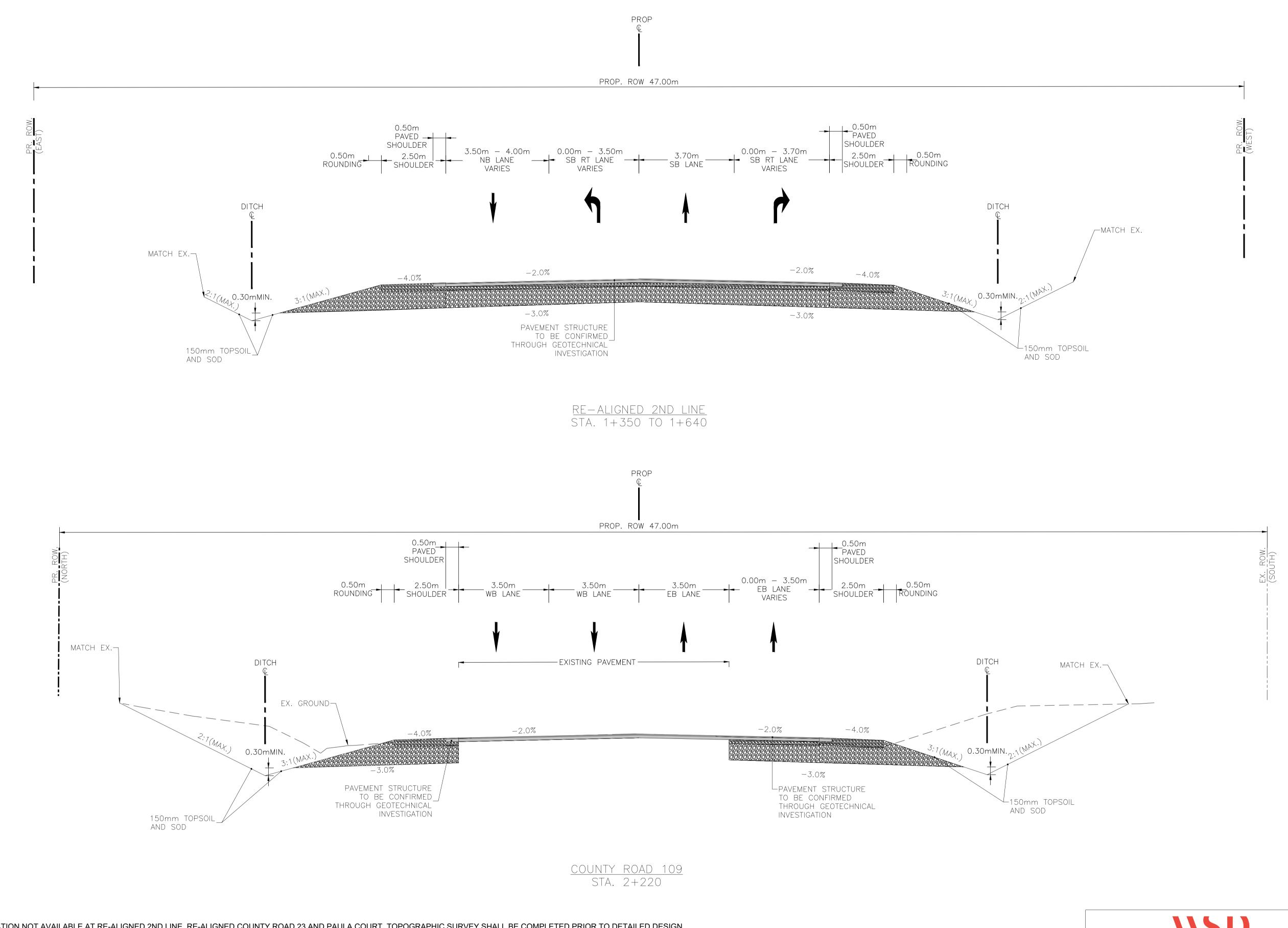
PAULA COURT

FROM RE-ALIGNED COUNTY RD 23 TO COUNTY RD 23 PLAN-PROFILE

DESIGN	A.S.	DRAWN	A.S.	CHECKED	A.G.	CONTRACT No. XXX-XXX	
SCALE:	1 : 500			DRAWING	\sim s		SHEET
DATE:	DEC 15, 202	23		NUMBER	U- ()	8

DESIGN BASE PLAN ISSUED FOR ESR PREFERRED DESIGN 0 12/15/2023 A.S. A.G. SURVEY PLAN DATE (MM/DD/YY) No. ISSUED FOR INITIAL SIGNED DIGITAL INFORMATION





- 1. EXISTING GROUND INFORMATION NOT AVAILABLE AT RE-ALIGNED 2ND LINE, RE-ALIGNED COUNTY ROAD 23 AND PAULA COURT. TOPOGRAPHIC SURVEY SHALL BE COMPLETED PRIOR TO DETAILED DESIGN.
- 2. ALL DIMENSIONS ARE IN METERS UNLESS OTHERWISE SPECIFIED.
- 3. THE CONTRACTOR SHALL VERIFY ALL RELEVANT ELEVATIONS, DIMENSIONS AND DETAILS ON SITE, ADJUST DIMENSIONS AS REQUIRED TO MATCH EXISTING CONDITIONS ON SITE, AND AS APPROVED BY THE CONTRACT ADMINISTRATOR.
- 4. MINIMUM ROADWAY PAVEMENT STRUCTURE TO BE USED OR MATCH TO EXISTING (PAVEMENT STRUCTURE TO BE CONFIRMED THROUGH GEOTECHNICAL INVESTIGATION).
- 5. DRIVEWAY STRUCTURE/MATERIAL TO MATCH EXISTING CONDITION.

Dufferin

100 COMMERCE VALLEY DRIVE WEST, THORNHILL L3T 0A1, ONTARIO, TEL. 905-882-1100. FAX. 905-882-0055

DUFFERIN COUNTY EA DUFFERIN COUNTY ROAD 109/RE-ALIGNED 2ND LINE TYPICAL SECTIONS

DESIGN	A.S.	DRAWN	A.S.	CHECKED	A.G.	CONTRACT No. XXX-XXX	
SCALE:	N.T.S.			DRAWING)	SHEET
DATE:	DEC 15, 20	23		NUMBER	1 -2		10

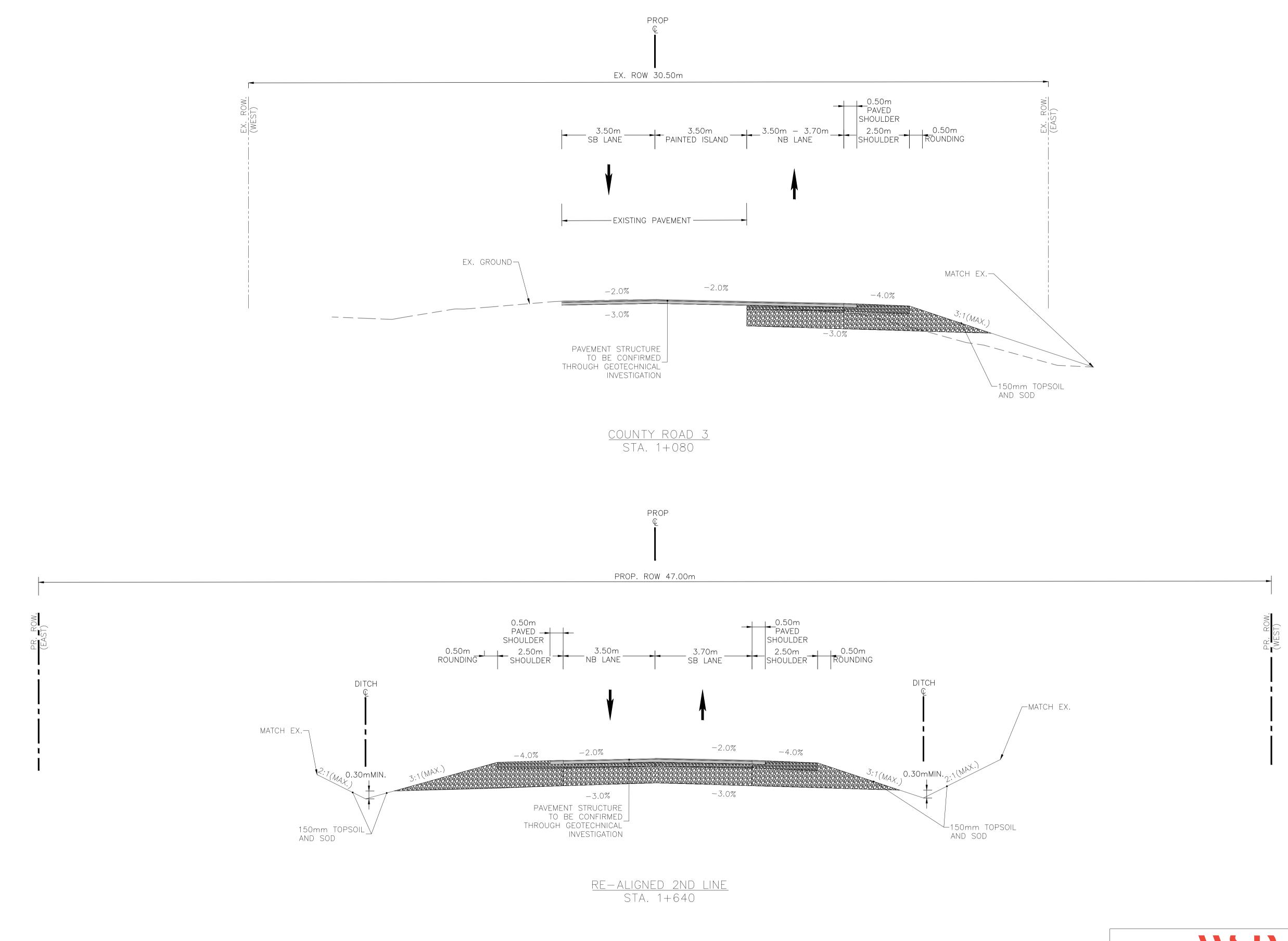
DESIGN
BASE PLAN
SURVEY PLAN

DIGITAL INFORMATION

DIGITAL INFORMATION

DESIGN

No. DATE (MM/DD/YY)
ISSUED FOR ESR PREFERRED DESIGN
INITIAL SIGNED



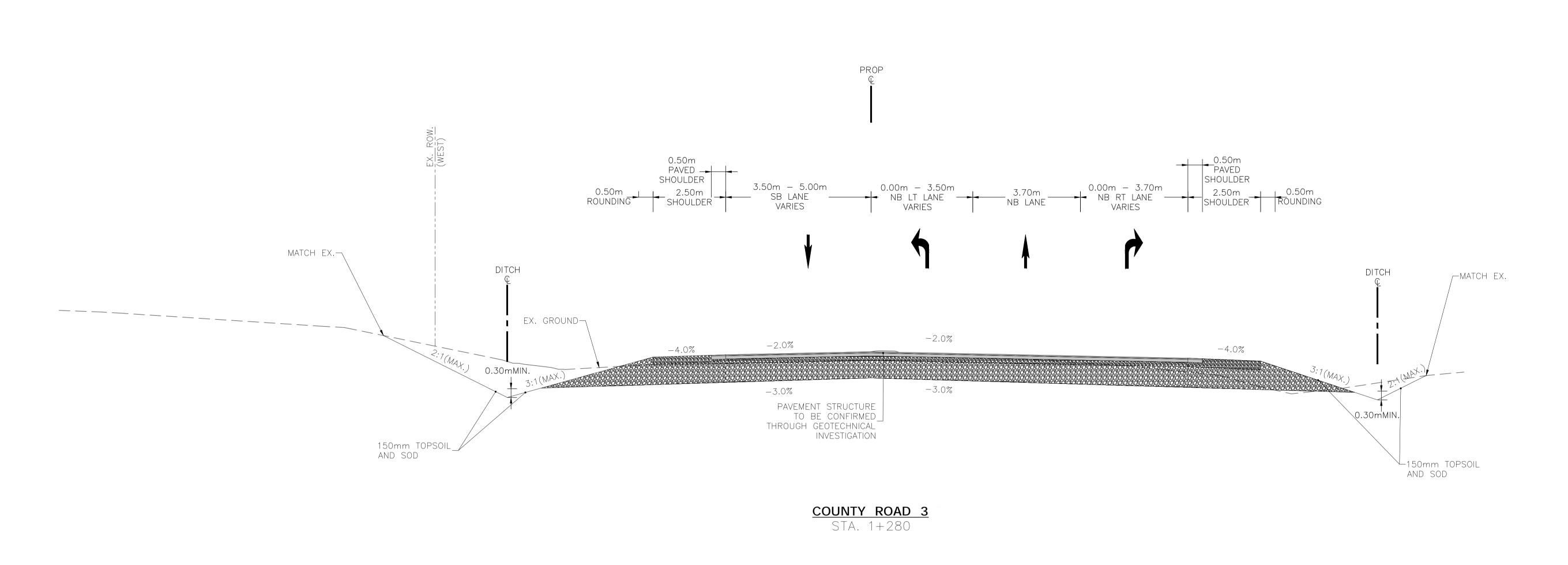
- 1. EXISTING GROUND INFORMATION NOT AVAILABLE AT RE-ALIGNED 2ND LINE, RE-ALIGNED COUNTY ROAD 23 AND PAULA COURT. TOPOGRAPHIC SURVEY SHALL BE COMPLETED PRIOR TO DETAILED DESIGN.
- 2. ALL DIMENSIONS ARE IN METERS UNLESS OTHERWISE SPECIFIED.
- 3. THE CONTRACTOR SHALL VERIFY ALL RELEVANT ELEVATIONS, DIMENSIONS AND DETAILS ON SITE, ADJUST DIMENSIONS AS REQUIRED TO MATCH EXISTING CONDITIONS ON SITE, AND AS APPROVED BY THE CONTRACT ADMINISTRATOR.
- 4. MINIMUM ROADWAY PAVEMENT STRUCTURE TO BE USED OR MATCH TO EXISTING (PAVEMENT STRUCTURE TO BE CONFIRMED THROUGH GEOTECHNICAL INVESTIGATION).
- 5. DRIVEWAY STRUCTURE/MATERIAL TO MATCH EXISTING CONDITION.

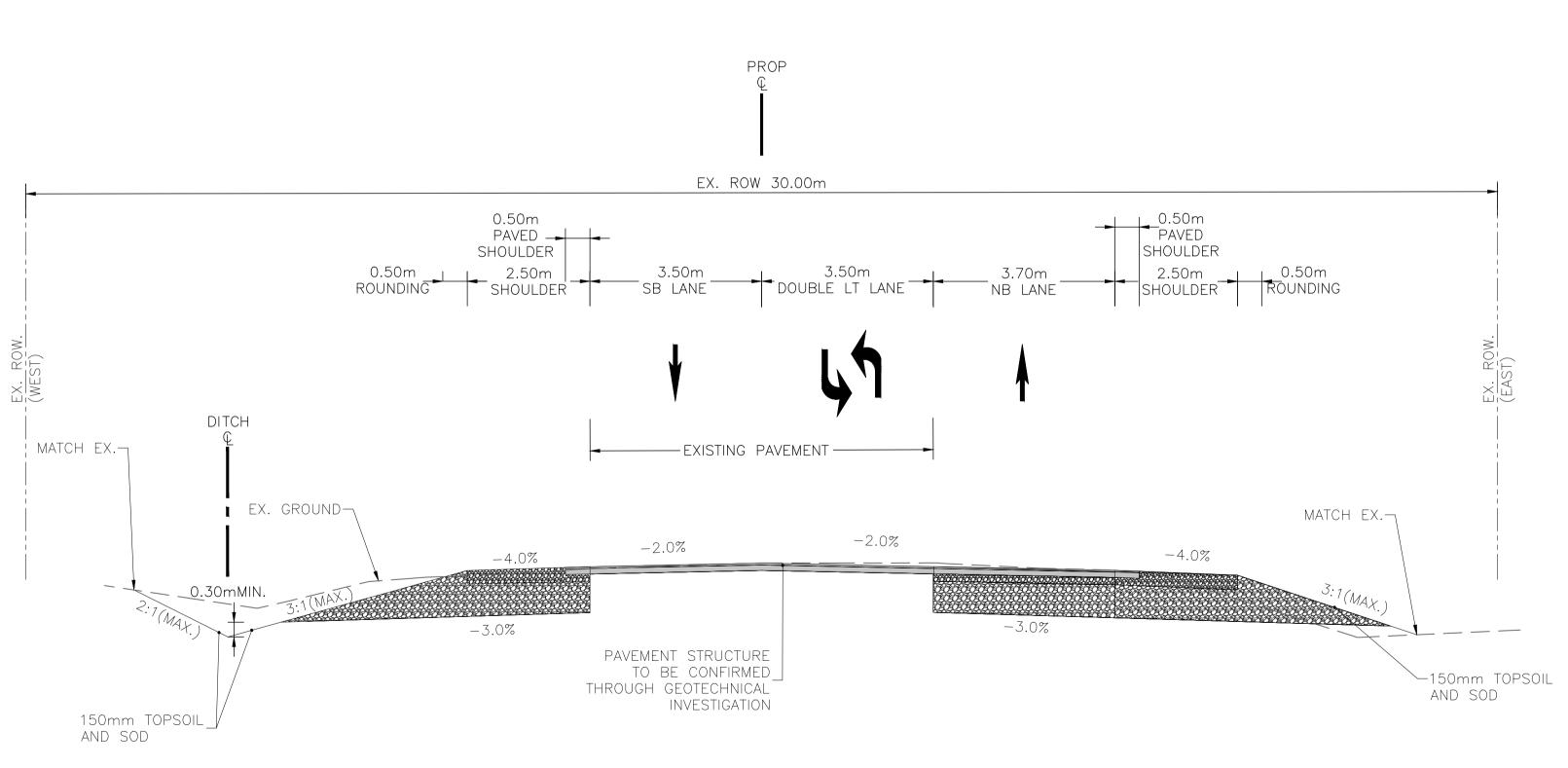
100 COMMERCE VALLEY DRIVE WEST, THORNHILL L3T 0A1, ONTARIO, TEL. 905-882-1100. FAX. 905-882-0055

DUFFERIN COUNTY EA RE-ALIGNED 2ND LINE/COUNTY ROAD 3 TYPICAL SECTIONS

DRAWN A.S. CHECKED A.G. CONTRACT No. XXX-XXX SCALE: SHEET N.T.S. DRAWING NUMBER T-3 DATE: DEC 15, 2023

DIGITAL INFORMATION	No.	(MM/DD/YY)	ISSUED FOR	INITIAL	SIGNED	
		DATE				ĺ
JRVEY PLAN	0	12/15/2023	ISSUED FOR ESR PREFERRED DESIGN	A.S.	A.G.	ĺ
ASE PLAN						
ESIGN						
						ĺ
						Í
						ĺ





COUNTY ROAD 3 STA. 1+140

NOTES:

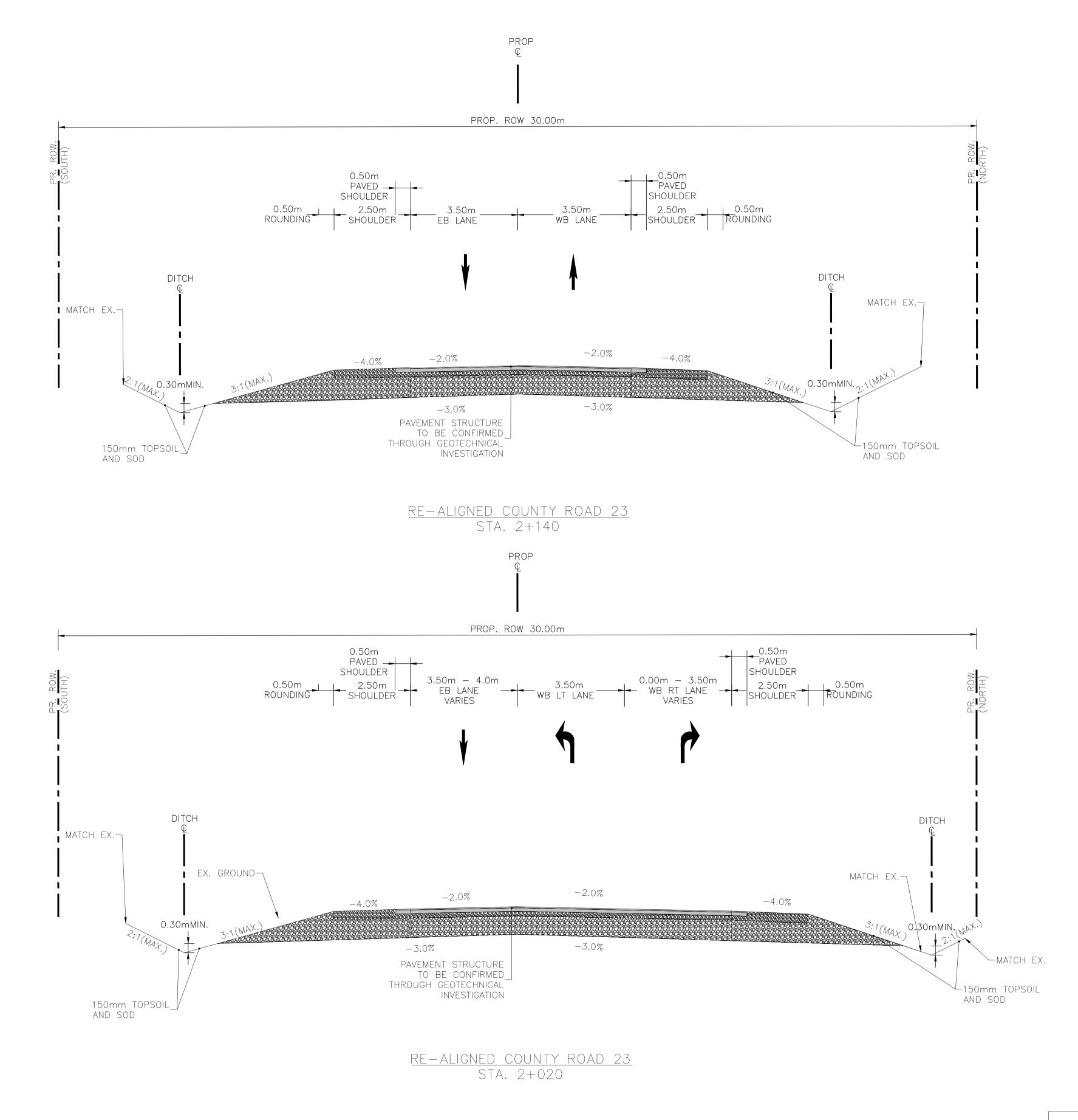
- 1. EXISTING GROUND INFORMATION NOT AVAILABLE AT RE-ALIGNED 2ND LINE, RE-ALIGNED COUNTY ROAD 23 AND PAULA COURT. TOPOGRAPHIC SURVEY SHALL BE COMPLETED PRIOR TO DETAILED DESIGN.
- 2. ALL DIMENSIONS ARE IN METERS UNLESS OTHERWISE SPECIFIED.
- 3. THE CONTRACTOR SHALL VERIFY ALL RELEVANT ELEVATIONS, DIMENSIONS AND DETAILS ON SITE, ADJUST DIMENSIONS AS REQUIRED TO MATCH EXISTING CONDITIONS ON SITE, AND AS APPROVED BY THE CONTRACT ADMINISTRATOR.
- 4. MINIMUM ROADWAY PAVEMENT STRUCTURE TO BE USED OR MATCH TO EXISTING (PAVEMENT STRUCTURE TO BE CONFIRMED THROUGH GEOTECHNICAL INVESTIGATION).
- 5. DRIVEWAY STRUCTURE/MATERIAL TO MATCH EXISTING CONDITION.

100 COMMERCE VALLEY DRIVE WEST, THORNHILL L3T 0A1, ONTARIO, TEL. 905-882-1100. FAX. 905-882-0055

DUFFERIN COUNTY EA **COUNTY ROAD 23** TYPICAL SECTIONS

DESIGN	A.S.	DRAWN	A.S.	CHECKED	A.G.	CONTRACT No. XXX-XXX	
SCALE:	N.T.S.			DRAWING		1	SHEET
DATE:	DEC 15, 20	23		NUMBER	-4	ŀ	12

DESIGN			
BASE PLAN			
SURVEY PLAN	0 12/15/2023	ISSUED FOR ESR PREFERRED DESIGN A.	. A.G.
DIGITAL INFORMATION	No. DATE (MM/DD/YY)	ISSUED FOR INIT	AL SIGNED



- 1. EXISTING GROUND INFORMATION NOT AVAILABLE AT RE-ALIGNED 2ND LINE, RE-ALIGNED COUNTY ROAD 23 AND PAULA COURT. TOPOGRAPHIC SURVEY SHALL BE COMPLETED PRIOR TO DETAILED DESIGN.
- 2. ALL DIMENSIONS ARE IN METERS UNLESS OTHERWISE SPECIFIED.
- 3. THE CONTRACTOR SHALL VERIFY ALL RELEVANT ELEVATIONS, DIMENSIONS AND DETAILS ON SITE, ADJUST DIMENSIONS AS REQUIRED TO MATCH EXISTING CONDITIONS ON SITE, AND AS APPROVED BY THE CONTRACT ADMINISTRATOR.
- 4. MINIMUM ROADWAY PAVEMENT STRUCTURE TO BE USED OR MATCH TO EXISTING (PAVEMENT STRUCTURE TO BE CONFIRMED THROUGH GEOTECHNICAL INVESTIGATION).
- 5. DRIVEWAY STRUCTURE/MATERIAL TO MATCH EXISTING CONDITION.

Dufferin county s

100 COMMERCE VALLEY DRIVE WEST, THO

100 COMMERCE VALLEY DRIVE WEST, THORNHILL L3T 0A1, ONTARIO, TEL. 905-882-1100. FAX. 905-882-0055

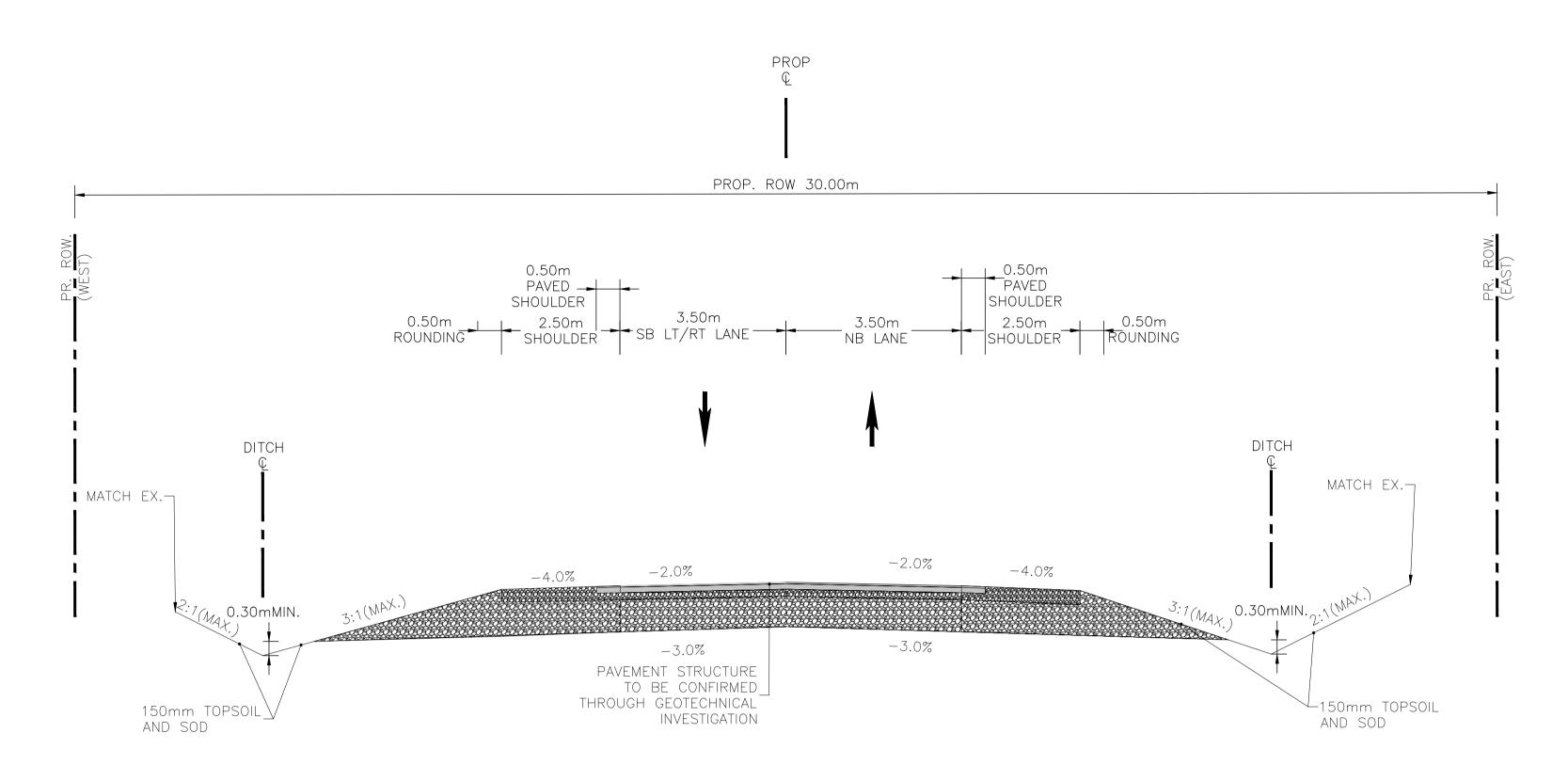
DUFFERIN COUNTY EA RE-ALIGNED COUNTY ROAD 23 TYPICAL SECTIONS

DESIGN A.S. DRAWN A.S. CHECKED A.G. CONTRACT No. XXX-XXX

SCALE: N.T.S. DRAWING NUMBER T-5

SHEET 13

DESIGN				
BASE PLAN				
SURVEY PLAN 0	12/15/2023	ISSUED FOR ESR PREFERRED DESIGN A.	S. /	A.G.
DIGITAL INFORMATION No.	DATE (MM/DD/YY)	ISSUED FOR INIT	AL SIG	SNED



<u>PAULA COURT</u> STA. 1+125 TO 1+235

NOTES:

- 1. EXISTING GROUND INFORMATION NOT AVAILABLE AT RE-ALIGNED 2ND LINE, RE-ALIGNED COUNTY ROAD 23 AND PAULA COURT. TOPOGRAPHIC SURVEY SHALL BE COMPLETED PRIOR TO DETAILED DESIGN.
- 2. ALL DIMENSIONS ARE IN METERS UNLESS OTHERWISE SPECIFIED.
- 3. THE CONTRACTOR SHALL VERIFY ALL RELEVANT ELEVATIONS, DIMENSIONS AND DETAILS ON SITE, ADJUST DIMENSIONS AS REQUIRED TO MATCH EXISTING CONDITIONS ON SITE, AND AS APPROVED BY THE CONTRACT ADMINISTRATOR.
- 4. MINIMUM ROADWAY PAVEMENT STRUCTURE TO BE USED OR MATCH TO EXISTING (PAVEMENT STRUCTURE TO BE CONFIRMED THROUGH GEOTECHNICAL INVESTIGATION).
- 5. DRIVEWAY STRUCTURE/MATERIAL TO MATCH EXISTING CONDITION.





100 COMMERCE VALLEY DRIVE WEST, THORNHILL L3T 0A1, ONTARIO, TEL. 905-882-1100. FAX. 905-882-0055

DUFFERIN COUNTY EA

PAULA COURT

TYPICAL SECTIONS

DESIGN	A.S.	DRAWN	A.S.	CHECKED	A.G.	CONTRACT No. XXX-XXX	
SCALE:	N.T.S.			DRAWING	Т 6	•	SHEET
DATE:	DEC 15, 20	23		NUMBER	1-0)	14

0	12/15/2023	ISSUED FOR ESR PREFERRED DESIGN	A.S.	A.G.
No.	DATE (MM/DD/YY)	ISSUED FOR	INITIAL	SIGNED
	0 No.	No DATE	No DATE ISSUED FOR	No DATE ISSUED FOR INITIAL